ISSN 1808-8546 (ONLINE) 1808-3765 (CD-ROM)

MAPPING AND CHARACTERIZATION OF GROUNDWATER USED FOR IRRIGATION IN THE VAZANTES DISTRICT REGION, ARACOIABA – CE

JOSÉ MANUEL DOS PASSOS LIMA ¹; MARIA JARDEANE LOPES PEREIRA ²; RAFAELLA DA SILVA NOGUEIRA ³; FRED DENILSON BARBOSA DA SILVA ⁴; GEOCLEBER GOMES DE SOUSA ⁵ AND PEDRO GABRIEL MONTEIRO DE OLIVEIRA ⁶

¹ Graduating in the Agronomy course at the University of International Integration of Afro-Brazilian Lusofonia, (Avenida da Abolição, 3, center, 62.790-000, Redenção/CE, Brazil. E-mail: passosmanuel@aluno.unilab.edu.br ² Undergraduate student in the Agronomy course at the University of International Integration of Afro-Brazilian Lusofonia (Avenida da Abolição, 3, center, 62.790-000, Redenção/CE, Brazil). E-mail: jardeanelopes290@gmail.com

 ³ Prof. PhD, Institute of Rural Development, University of International Integration of Afro-Brazilian Lusofonia, (Avenida da Abolição, 3, center, 62.790-000, Redenção/CE, Brazil). Email: rafaellanogueira@unilab.edu.br
 ⁴ Prof. Doctor, Institute of Rural Development, University of International Integration of Afro-Brazilian Lusofonia

(Avenida da Abolição, 3, center, 62.790-000, Redenção/CE, Brazil). E-mail: freddenilson@unilab.edu.br ⁵ Prof. Doctor, Institute of Rural Development, University of International Integration of Afro-Brazilian Lusofonia,

(Avenida da Abolição, 3, center, 62.790-000, Redenção/CE, Brazil). Email: sousagg@unilab.edu.br

⁶ Graduating in the Agronomy course at the University of International Integration of Afro-Brazilian Lusofonia, (Avenida da Abolição, 3, center, 62.790-000, Redenção/CE, Brazil. E-mail: pgabrielce@aluno.unilab.edu.br

1 RESUMO

Objetivou-se georreferenciar a distribuição de poços rasos destinados a irrigação e consumo humano, bem como caracterizar a qualidade da água dessas fontes hídricas no distrito de Vazantes, em Aracoiaba-CE. O trabalho foi realizado no distrito de Vazantes, localizado no município de Aracoiaba, na região do Maciço de Baturité, Ceará. Foram avaliados sete poços do tipo amazonas, também denominados de cacimba, na qual as coletas das amostras de água foram realizadas em recipiente de garrafas plásticas, PETs, de 250 mL devidamente limpas e hermeticamente fechadas e encaminhadas ao laboratório para análise. As amostras foram coletadas no mês de julho de 2022, período referente ao final da estação chuvosa. Os parâmetros avaliados foram: condutividade elétrica da água (CE_a), potencial Hidrogeniônico (pH) e sais dissolvidos totais (SDT). A qualidade da água subterrânea nos poços avaliados apresentou inadequações nos parâmetros pH e CE_a quanto aos padrões de potabilidade, na qual o poço P3 apresentou desconformidade para o pH. A grande maioria dos poços avaliados (P1, P2, P4, P6 e P7) apresentaram parâmetros em conformidade com a legislação, podendo ser utilizados pelos proprietários tanto para a irrigação como para as atividades domésticas.

Palavras-chaves: qualidade da água, irrigação, sensoriamento remoto.

PASSOS-LIMA, JM; PEREIRA, MJL; NOGUEIRA, RS; SILVA, FDB; SOUSA, GG; OLIVEIRA, PGM MAPPING AND CHARACTERIZATION OF GROUNDWATER USED FOR IRRIGATION IN THE REGION OF VAZANTES DISTRICT, ARACOIABA – CE

2 ABSTRACT

The objective was to georeference the distribution of shallow wells used for irrigation and human consumption, as well as to characterize the water quality of these water sources in the district of Vazantes, in Aracoiaba-CE. The work was carried out in the district of Vazantes, located in the municipality of Aracoiaba, in the region of Maciço de Baturité, Ceará. We evaluated seven wells of the Amazonas type, also known as cacimba, in which the water samples were collected in properly cleaned and hermetically sealed 250 mL plastic bottles (PET) and sent to the laboratory for analysis. The samples were collected in the month of July 2022, the period referring to the end of the rainy season. The parameters evaluated were: water electrical conductivity (EC_w), hydrogen potential (pH) and total dissolved salt (TDS). The quality of the groundwater in the wells evaluated showed inadequacies in the pH and EC_w parameters with regard to potability standards, in which well P5 presented nonconformity regarding electrical conductivity, while well P3 presented nonconformity for pH. The vast majority of wells evaluated (P1, P2, P4, P6 and P7) presented parameters in compliance with legislation and can be used by owners for both irrigation and domestic activities.

Keywords: water quality, irrigation, remote sensing.

3 INTRODUÇÃO

Groundwater is water present below the surface of the ground and is used as a public and private supply to meet social needs such as human consumption and industry (Deus; Latuf, 2022; Alexandre et al., 2021) and is widely used in agriculture. According to the National Water Agency (ANA, 2023), it is estimated that the availability of groundwater in Brazil is approximately 13,205 m³ s⁻¹ and that its distribution throughout the national territory uniform, given is not that the hydrogeological characteristics of aquifers are variable. In the regions of the municipalities related to the backlands of Ceará, the hydrogeological domain of the rocks is a crystalline lithology; in general, the deep wells in this region have salinization problems, with the electrical conductivity of most of these water sources varying between 1.0 and 6.0 dS m⁻¹ and with a flow rate of less than 3.0 m³ h⁻¹ (Lessa et al., 2023).

The main characteristic of the semiarid northeastern region is the annual occurrence of irregular rains, with a greater concentration of these rains occurring in the first half of the year, in addition to high temperatures and low relative humidity, which, associated with the geological nature of the region, directly influence the salinization of waters. underground (Nunes *et al.*, 2022), considering that the presence of salts in groundwater is directly related to the capacity for mineral dissolution, the lack of water circulation and the predominant types of rock in the region (Leite; Wendland; Gastmans, 2021), which could compromise the use of this water source for irrigation and/or human consumption.

The groundwater used for irrigation represents an important input for northeastern agribusiness, necessitating adequate monitoring of these water sources to manage them in a rational and efficient way while irrigating crops without causing problems with soil salinization. In this sense, Holanda et al. (2016) emphasized that the quality of water intended for irrigation must be evaluated in terms of three main aspects: salinity risk, water infiltration into the soil and the toxicity of specific ions to plants. Therefore, the determination of physicochemical parameters provides

support for evaluating the possibility of salt precipitation and salinity induction as a result of irrigation practices (Mantovani; Bernardo; Palaretti, 2012).

A survey was carried out by Lessa et al. (2023), evaluating the potential of wells with brackish underground waters for use in different agricultural production systems in the northeastern semiarid region, highlighted the need to seek to diversify production systems as well as adopt strategies aimed at using these waters in biosaline agriculture, such as plant tolerance to salt and water demand. Nunes et al. (2022), when evaluating the water quality of underground resources for agricultural purposes in the irrigated perimeter of Morada Nova in Ceará, they highlighted the importance of irrigators replacing the surface irrigation method with localized irrigation, enabling the expansion of the irrigated area in the perimeter.

Currently, geographic information systems (GISs) are being widely used to monitor and determine water quality, as well as the spatial distribution of surface and underground water resources. An important tool for monitoring groundwater is the Groundwater Information System (SIAGAS), which is an information system developed by the Geological Survey of Brazil (SIAGAS, 2023). According to Cruz, Resende and Amorim (2010), through GIS, it is possible to manipulate georeferenced attributes quickly through the production of maps, graphs and spreadsheets that enable, for example, the analysis of the spatial behavior of variables indicating the quality of water throughout a given region of interest.

In view of the above, the aim was to georeference the distribution of shallow wells intended for irrigation and human consumption, as well as characterize the quality of water from these water sources in the district of Vazantes, in Aracoiaba-CE.

4 MATERIALS AND METHODS

The present work was carried out in the district of Vazantes, which is located in the municipality of Aracoiaba (Figure 1) and is located under the geographic coordinates 4° 25' 09"S, 38° 42' 14"W in the Massif de Baturité region at 89 km from the capital Fortaleza – CE, with an altitude of 102 m. The municipality has a hot subhumid tropical climate, with predominant rains in the summer and autumn seasons and droughts in the winter months (Köppen, 1923). The area has an average annual rainfall of 947 mm, which is concentrated between January and May, with an average temperature between 26°C and 30°C (IPECE, 2022).

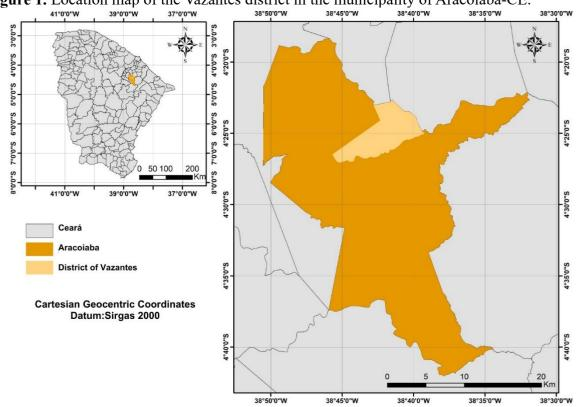
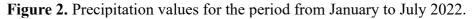
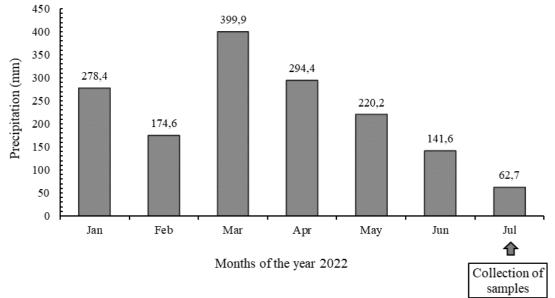


Figure 1. Location map of the Vazantes district in the municipality of Aracoiaba-CE.

Source: Authors (2023).

Figure 2 shows the precipitation values between January and July for the period 2022 (FUNCEME, 2022).





Source: Cearense Foundation of Meteorology and Water Resources (2022).

Field visits were carried out with the of collecting information and aim quantifying the distribution of wells in the Vazantes district. Next, the geographic coordinates of the wells were determined through georeferencing with the aid of the GPS (Global Positioning System) model Garmim 76 scx. Using Google Earth Pro software, an image of the study area was obtained and georeferenced in the QGIS 3.32 program to create a spatial distribution map of the wells.

Water samples from seven wells of the Amazon type, also called cacimbas, were evaluated; the water samples were collected in containers made of plastic bottles (PETs) (250 mL), duly cleaned and hermetically closed and subsequently sent to the Bromatology Laboratory, which is located on the Campus das Auroras from the University of International Integration of Afro-Brazilian Lusofonia (UNILAB), for laboratory analysis. The water samples were collected in July 2022, the period corresponding to the end of the rainy season, as shown in Figure 2.

The parameters evaluated were water electrical conductivity (EC_w), hydrogen potential (pH) and total dissolved salt (TDS) content. The electrical conductivity was measured using an AZ bench multiparameter

device (model 86505), and the hydrogenation potential was determined by an MS TECNOPON pH meter (model dissolved Total salt mPA210). concentrations were calculated based on the electrical conductivity of the water using QualiGraf software from the Fundação Cearense de Meteorologia e Recursos Hídricos (FUNCEME, 2014).

After carrying out the analyses, the water characteristics were compared between the wells, and the water quality was compared according to the potability standards of CONAMA Resolution No. 357 of March 17, 2005, for EC_w and pH (BRASIL, 2005) and the Ministry of Health Ordinance No. 2,914/2011 for STD (BRASIL, 2011).

5 RESULTS AND DISCUSSION

The spatial distribution of the wells in which the water samples for evaluation were located and collected is shown in Figure 3. The wells are distributed among surrounding communities that make up the district of Vazantes and are located on private properties dug by the owners themselves.

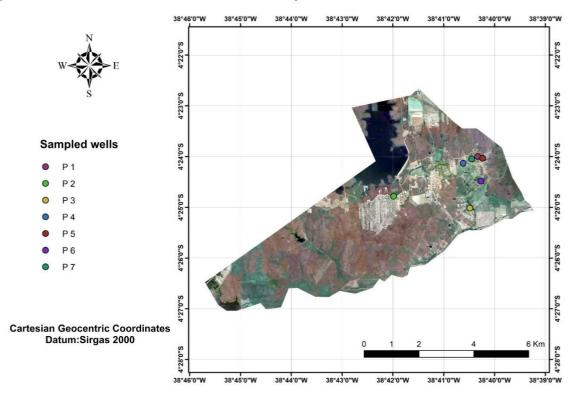


Figure 3. Location of the wells where water samples were collected in the Vazantes district.

Source: Authors (2023)

Agricultural and livestock activity is quite widespread in the region. In times of drought, where water scarcity limits these activities. groundwater becomes an alternative use, with the use of this water source in the region mainly for irrigation, human consumption, animal husbandry and domestic activities. Groundwater directly contributes to the expansion of irrigated agriculture in different regions of the world (Lima, 2022). In Pakistan, 73% of irrigated areas originate from underground sources through tubular wells, which guarantees economic and food security in the region (Qureshi, 2020; Sarwar et al., 2021).

A survey was carried out by Azlaoui et al. (2021) evaluated the quality of groundwater in the semiarid region of Algeria intended for irrigation and human consumption. The researchers emphasized the importance of monitoring and mapping the geographic distribution and quality of groundwater, which provides the generation of information that can assist in decisionmaking related to the adoption of policies for the use of these water resources, aiming at better management of these water sources, even for the implementation of irrigation projects.

The physicochemical parameters of the groundwater samples analyzed in this study are shown in Table 1. For the EC_w parameter, 6 samples presented values within the range permitted by legislation (0.340 dS m⁻¹) for human consumption, varying between 0.064 dS m⁻¹ (P6) and $0.250 \,\mathrm{dS} \,\mathrm{m}^{-1}$ (P4). The highest level of water salinity was observed in well P5, with an $EC_w 0.704 \text{ dS m}^{-1}$, which was above what was permitted by legislation (Table 1). Considering that EC is strongly related to the presence of ions and particles electrically charged by dissolved solids, it is believed that the low values of electrical conductivity observed in most wells are attributed to the high rates of rainfall in the region during the rainy season, which contributed to the greater accumulation of groundwater,

Parameters			
Samples	ECw	рН	TDS
	(dS m ⁻¹)	from water	(mg L ⁻¹)
P1	0.149	7.1	96.85
P2	0.128	6.8	83.20
P3	0.157	5.8	102.05
P4	0.250	7.7	162.50
P5	0.704	7.3	457.60
P6	0.064	6.5	41.60
P7	0.073	7.4	47.45
MVA	0.340	6-9	1000

resulting in a reduction in the salt content of these wells.

Table 1. Physicochemical parameters of groundwater in the Vazantes district.

Q: Well; MVA: Maximum value allowed; EC_w: Electrical conductivity of water; pH: Hydrogenionic potential; TDS: Total dissolved salts.

Source: Authors (2023)

Evaluating the quality of water from wells in rural areas in the municipality of Viçosa in Ceará, Magalhães *et al.* (2019) also reported low values of water electrical conductivity, which was also justified by the influence of precipitation during the evaluation period. It is important to highlight that the electrical conductivity of water is the most commonly used parameter for expressing the concentration of dissolved salts in water and is widely used for assessing the quality and classification of water intended for irrigation (Holanda *et al.*, *2016*).

The hydrogen potential (pH) is determined by the concentration of hydrogen ions and is used to indicate the degree of acidity or alkalinity of a solution. Most groundwater has a pH between 5.5 and 8.5 (CETESB, 2018). The pH values of the samples from wells P1, P2, P4, P5, P6 and P7 (Table 1) were within the range permitted by legislation for supply, in accordance with the potability standards of CONAMA resolution no. 357 of March 17, 2005, with pH values ranging from 6.5 to 7.7. António *et al.* (2022), evaluating the quality of water from underground sources in the community of Piroás in the municipality of Redenção, CE, also observed pH values similar to those obtained in this work.

Only well P3 presented a pH value (5.8) below that permitted by legislation, unsuitable making it for human consumption. For irrigation, this parameter is highly important; therefore, the detection of an abnormal pH value should be considered a warning that it is necessary to carry out a detailed assessment of the water, as the application of very acidic water can increase the acidity concentration. soil and can cause damage to plants (Almeida, 2010). One factor that may have a direct influence on the pH is the dissolution of rocks present in the crystalline basement in which the wells are located (Silva; Araújo; Souza, 2007).

Total dissolved salts (TDS) are inorganic salts and materials dissolved in water, where the amount of salt is strongly influenced by the geological conditions in which the water sources are located and the amount of rainfall (Braga *et al.*, 2021). According to current ordinance n^o 2,914/11 (Brasil, 2011), regarding the classification of TDS, all the water samples from the wells were classified as fresh water (TDS < 500 Mg/L) and were within the maximum potability limit. established by an ordinance (1000 Mg L ⁻¹); however, the highest value for total dissolved salts was obtained in the water sample from well P5, with a value of 457.60 Mg L ⁻¹, which was directly proportional to the electrical conductivity of the water, indicating a close relationship between these two physicochemical parameters (EC_w and TDS). Furthermore, it is worth highlighting that salt concentrations in groundwater tend to decrease during the rainy season when the volume of water is significantly greater.

Research was carried out by Alexandre *et al.* (2021) studied the community of Barreiros in Aratuba, CE, by evaluating the quality of water from wells intended for irrigation; the researchers found that the TDS values were similar to those in the present work. Similarly, Mendonça *et al.* (2019), evaluating the quality of groundwater intended for human consumption in the Recôncavo region of Bahia, also verified values for TDS in accordance with legislation.

By comparing the physicochemical parameters of the water samples from the wells analyzed with the reference results for use in irrigation based on FAO bulletin 29 by Ayers and Westcot (1985), expressed in Table 2, a restriction for use was observed regarding the pH only for well P3, which was outside the normal range of use, in which a slightly acidic pH was obtained (5.8).

Parameter	Reference value for use in irrigation	Classification
pH (Hydrogen potential)	6.5 - 8.4	Normal range of use
EC _w (Electrical conductivity)	$<0.700 \text{ dS m}^{-1}$ 0.700 - 3.0 dS m $^{-1}$ $>3.0 \text{ dS m}^{-1}$	No degree of use restrictions Slight to moderate degree of use restriction Severe degree of restriction of use
TDS (Total Dissolved Salts)		No degree of use restrictions Slight to moderate degree of use restriction Severe degree of restriction of use

 Table 2. Restrictions on water use for irrigation.

Source: Ayers and Westcot, (1985).

pH is an extremely important parameter in water dynamics because it helps in the precipitation of toxic chemical elements such as heavy metals; therefore, the detection of an abnormal pH value must be considered a warning that a detailed assessment is necessary. Water containing toxic ions can even negatively affect soil fertility and can also damage the root system of plants (Santos *et al.*, 2021; Almeida, 2010).

In relation to electrical conductivity, wells P1, P2, P3, P4, P6 and P7 did not present any degree of restriction of use, with a variation from 0.064 to 0.250 dS m⁻¹, and

can be used for irrigation of most crops in almost all types of soil. Only well P5 presented a moderate degree of use restriction (0.704 dS m ⁻¹), presenting restrictions for some plants, mainly glycophyte crops that are sensitive to salinity, requiring slightly more caution in irrigation management. However, for Ayers and Westcot (1985), a deviation of 10% to 20% above or below reference values is of little importance, as other factors can affect crop yields. However, it is worth highlighting that some strategies can be adopted to manage irrigation with water containing saline water, such as mixing water of different salinities, cyclically using water, and using saline water in the stages in which the crop shows greater tolerance, in addition to the use of organic fertilizers (Lacerda *et al.*, 2016).

Regarding the total dissolved salt concentration in the groundwater of the Vazantes district, similar to the electrical conductivity, the results indicated that wells P1, P2, P3, P4, P6 and P7 did not restrict the use of water for irrigation (<450 Mg L⁻¹), which ranged from 41.60 to 162.50 Mg L $^{-1}$ of TDS. On the other hand, only well P5 presented a slight to moderate degree of use restriction, with a TDS value of 457.60 Mg/L. This parameter is also widely evaluated for irrigation purposes and corresponds to the total weight of mineral constituents present in the water; this parameter is substantially composed of sodium, magnesium, chloride, calcium, carbonate and bicarbonate ions (Alexandre et al., 2021). Thus, the use of water with a high content of dissolved salts for irrigation in localized systems, without an adequate management strategy, may cause clogging of emitters, harm plants and cause a decrease in water availability in the soil (Bernardo et al., 2019).

6 CONCLUSIONS

The use of geoprocessing techniques, based on tools from Geographic Information Systems (GIS), allowed the spatial distribution of shallow wells in the Vazantes district to be determined.

The quality of the groundwater in the evaluated wells showed inadequate pH and EC parameters in terms of potability standards; for example, the P5 well presented nonconformity in terms of electrical conductivity, while the P3 well presented nonconformity for pH. It is necessary to carry out assessments of other physical-chemical parameters related to water quality, seeking other means of use. The vast majority of wells evaluated (P1, P2, P4, P6 and P7) presented parameters in compliance with legislation and can be used by owners for both irrigation and domestic activities.

7 ACKNOWLEDGMENTS

The authors would like to thank the National Council for Scientific and Technological Development (CNPq) for providing financial support to carry out this research and for the conception of the scholarship.

8 REFERENCES

ALMEIDA, OA. **Quality of irrigation water**. 1st ed. Cruz das Almas: Embrapa Mandioca e Fruticultura, 2010. Available at: https://www.alice.cnptia.embrapa.br/alice/bi tstream/doc/875385/1/livroqualidadeagua.p df. Accessed on: 14 Oct. 2023.

ALEXANDRE, ML; BRITO, AP M; SANTOS, I. MM; SILVA, FDB; SOUSA, GG; NOGUEIRA, RS. Spatialization of the quality of groundwater intended for irrigation in the agricultural community of Barreiros, Aratuba – CE. **Brazilian Journal of Irrigated Agriculture**, Fortaleza, v. 15, no. 1, p. 36-47, 2021.

A-N-A. **Groundwater Availability by UGRH.** Brasília, DF: ANA, 2023.

Available in:

https://metadados.snirh.gov.br/geonetwork/ srv/api/records/8e1ea4da-bdc1-4614-8182-2d53af90 cc72. Accessed on: 20 Oct. 2023.

ANTÓNIO, PP; GOMES, KJS; SILVA, FDB; NOGUEIRA, RS. Mapping of water quality in springs in the Piroás Redenção/CE community. **Nature and** **Conservation**, Aracaju, v. 15, no. 1, p. 67-77, 2022.

AYERS, RS; WESTCOT, DW. **Water quality for agriculture**. Rome: Food and Agriculture Organization of the United Nations, 1985. v. 29.

AZLAOUI, M.; ZEDDOURI, A.; HAIED, N.; NEZLI, IE; FOUFOU, A. Assessment and mapping of groundwater quality for irrigation and drinking in a semiarid area in Algeria. Journal of Ecological Engineering, Lublin, v. 22, no. 8, p. 19-32, 2021.

BERNARDO, S.; MANTOVANI, EC; SILVA, DD; SOARES, AA. Irrigation manual. 9. ed. Viçosa, MG: UFV, 2019.

BRAGA, EDAS; AQUINO, MD; ROCHA, CMS; MENDES, LSAS; SALGUEIRO, ARGNL. Classification of groundwater based on estimated total dissolved solids. **Underground Waters**, São Paulo, v. 35, no. 2, p. 1-7, 2021.

BRASIL. National Environmental Council. **CONAMA Resolution No. 357 of March 17, 2005**. Provides for the classification of bodies of water and environmental guidelines for their classification, as well as establishing the conditions and standards for releasing effluents, and provides other measures. Brasília, DF: Presidency of the Republic, 2005. Available at: https://www.icmbio.gov.br/cepsul/images/st ories/legislacao/Resolucao/2005/res_conam a_357_2005_classificacao_corpos_agua_rtf cda_altrd_res_393_2007_397_2008_410_2 009_430_2011.pdf. Accessed on: 15 Oct. 2023.

BRASIL. Ministry of Health. Ordinance No. 2,914, of December 12, 2011. Provides for control and surveillance procedures for the quality of water for human consumption and its potability standards. Brasília, DF: Presidency of the Republic, 2011. Available at:

https://bvsms.saude.gov.br/bvs/saudelegis/g m/2011/prt2914_12_12_2011.html. Accessed on: 15 Oct. 2023.

CETESB. Inland Water Quality Reports in the State of São Paulo - 2017. Appendix E: Environmental significance of quality variables. São Paulo: Government of the state of São Paulo, 2018. Available at: https://cetesb.sp.gov.br/aguasinteriores/publicacoes-e-relatorios/. Accessed on: 21 Oct. 2023.

CRUZ, BUT; RESENDE, RS; AMORIM, JRA. Analysis of the Spatial Distribution of Groundwater Quality Parameters for Irrigation in the Semi-Arid Region of the State of Sergipe. **Brazilian Journal of Water Resources**, Porto Alegre, v. 15 n. 2, p. 105-113, 2010.

DEUS, FO; LATUF, MO. Uses of underground water resources in the Hydrographic Circumscription Surrounding the Furnas Reservoir. **Society & Nature**, Uberlândia, v. 34, no. 1, p. 1-14, 2022.

FUNCEME. **Rain gauge stations**. Fortaleza: Government of the state of Ceará, 2022. Available at: http://www.funceme.br/?page_id=2694. Accessed on: 21 Oct. 2023.

FUNCEME. **Qualigraf** – Classification of water for irrigation purposes (SAR/USSL). Version 1.17. Fortaleza: Government of the state of Ceará, 2014. Available at: http://www5.funceme.br/qualigraf/mi/midia /show/3. Accessed on: 17 Oct. 2023.

HOLANDA, JS; AMORIM, JRA; NETO, M.; HOLLAND, AC; SÁ, FVS. Water quality for irrigation. *In*: GHEYI, HR; DAYS, NS; LACERDA, CF; GOMES FILHO, E. (org.). **Salinity management in** **agriculture**: Basic and applied studies. Fortaleza: INCTSal, 2016. v. 2, p. 35-50.

IPECE. **Municipal Profile** - Aracoiaba. Fortaleza: Government of the state of Ceará, 2022. Available at: http://ipecedata.ipece.ce.gov.br/ipece-dataweb/module/perfil-municipal.xhtml. Accessed on: 15 Oct. 2023.

LACERDA, CF; COSTA, RNT; BEZERRA, MA; NEVES, ALR; SOUSA, GG; GHEYI, HR Management strategies for the use of saline water in agriculture. *In*: GHEYI, HR; DAYS, NS; LACERDA, CF; GOMES FILHO, E. (org.). **Salinity management in agriculture: Basic and applied studies**. Fortaleza: INCTSal, 2016. v. 2, p. 337-352.

MILK, CMC; WENDLAND, E.; GASTMANS, D. Hydrogeochemical characterization of groundwater used for public supply in the northeast portion of the Guarani Aquifer System. **Sanitary and Environmental Engineering**, Rio de Janeiro, v. 26, no. 1, p. 29-43, 2021.

LESSA, CIN; LACERDA, CF; CAJAZEIRAS, CCDA; NEVES, ALR; LOPES, FB; SILVA, AO; SOUSA, HC; GHEYI, HR; NOGUEIRA, RS; LIMA, SCRV; COSTA, RNT; SOUSA, GG. Potential of Brackish Groundwater for Different Biosaline Agriculture Systems in the Brazilian Semi-Arid Region. **Agriculture**, Basel, vol. 13, no. 3, p. 1-22, 2023.

LIMA, LA. Use of groundwater in irrigated agriculture. *In*: PAOLINELLI, A.; DOURADO NETO, D.; MANTOVANI, EC (org.). **Irrigated agriculture in Brazil**: Water Resources and Sustainability. Piracicaba: ESALQ; Viçosa: ABID, 2022. v. 1, p. 125-146. MAGALHÃES, LCA; MOREIRA JÚNIOR, FA; LIMA, FSP; FREIRE, LL; BARBOSA, PGA. Assessment of water quality from wells in rural and urban areas of the city of Viçosa do Ceará (Brazil) according to physical and chemical parameters. **Brazilian Environmental Magazine**, Recife, v. 6, no. 1, p. 60-70, 2019.

MANTOVANI, EC; BERNARDO, S.; PALARETTI, LF. **Irrigation**: principles and methods. 3rd ed. Viçosa: UFV, 2012.

MENDONÇA, FC; ALMEIDA, RS; OLIVEIRA, DF; SANTOS, AG. Assessment of the quality of water for human consumption in an underground source in the Recôncavo region of Bahia. **Underground Waters**, São Paulo, v. 33, no. 4, p. 1-8, 2019.

NUNES, KG; COSTA, RNT; CAVALCANTE, IN; GONDIM, RS; LIMA, SCRV; MATEOS, L. Groundwater resources for agricultural purposes in the Brazilian semiarid region. **Brazilian Journal of Agricultural and Environmental Engineering**, Campina Grande, v. 26, no. 12, p. 915-923, 2022.

QGIS Development Team. QGIS Geographic Information System. Open Source Geospatial Foundation Project, 2023. Available at: https://www.qgis.org/pt_BR/site/forusers/do wnload.html. Accessed on: 20 Oct. 2023.

QURESHI, AS. Groundwater Governance in Pakistan: From Colossal Development to Neglected Management. **Water**, Basel, vol. 12, no. 11, p. 1-19, 2020.

SANTOS, AG; ALMEIDA, SS; SILVA, AP; SPADON, F.; REIS, MS; SA, OR; TELES, TC. Macroscopic impacts and water quality of urban springs in the municipality of Passos-MG. **Brazilian Journal of Animal and Environmental Research**, Curitiba, v. 4, no. 2, p. 2083-2098, 2021.

SARWAR, A.; AHMAD, SR; REHMANI, MIA; ASIF JAVID, M.; GULZAR, S.; SHEHZAD, MA; DAR, JS; BAAZEEM, A.; IQBAL, MA; UR RAHMAN, MH; SKALICKY, M.; BRESTIC, M.; EL SABAGH, A. Mapping Groundwater Potential for Irrigation, by Geographical Information System and Remote Sensing Techniques: A Case Study of District Lower Dir, Pakistan. **Atmosphere**, Basel, vol. 12, no. 6, p. 1-19, 2021. SIAGAS. Groundwater Information Systems. Brasília, DF: Geological Survey of Brazil, 2023. Available at: http://siagasweb.cprm.gov.br/layout/. Accessed on: 20 Oct. 2023.

SILVA, FJAD; ARAÚJO, ALD; SOUZA, ROD. Groundwater in Ceará - installed wells and salinity. **Revista Tecnologia**, Fortaleza, v. 28, no. 2, p. 136-159, 2007.

KÖPPEN, W. **The Earth's Climates**. Berlin: W. Guyter, 1923.